THE ARQUIGRAFIA PROJECT

☐ ARQUIGRAFIA

CRIAR UMA CONTA

ENTRAR



















































Cadastrar-se O projeto FAQ

















O Arquigrafia tem envidado todos os esforços para que nenhum direito autoral seja violado. Todas as imagens passiveis de download no Arquigrafia possuem uma licença Creative Commons especifica. Caso seja encontrado algum arquivo/imagem que, por qualquer motivo, o autor entenda que afete seus direitos autorais, clique aqui e informe à equipe do portal Arquigrafía para que a situação seja imediatamente regularizada.

O Arquigrafia conta com um total de 13254 fotos. Faça o login e compartilhe também suas imagens.

Arquigrafia - 2019 - Arquigrafia é uma marca registrada (INPI). Este site possui uma licenca Creative Commons Attribution 3.0

Vânia Mara Alves Lima

University of São Paulo School of Communications and Arts

Cibele de Araújo Camargo **Marques dos Santos** University of São Paulo School of Communications and Arts

Artur Simões Rozestraten University of São Paulo School of Architecture and Urbanism

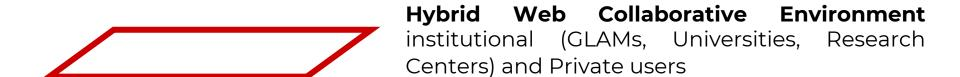


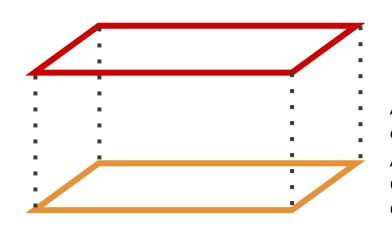


You can also upload and share your images!

Other users can do the same with the pictures you have uploaded, promoting an interconnection between people, landscapes, cities and buildings.

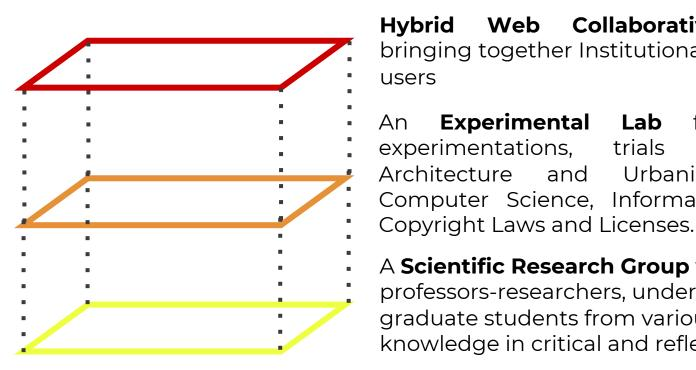
open public non-profit collaborative





Hybrid Web Collaborative Environment bringing together Institutional users and private users

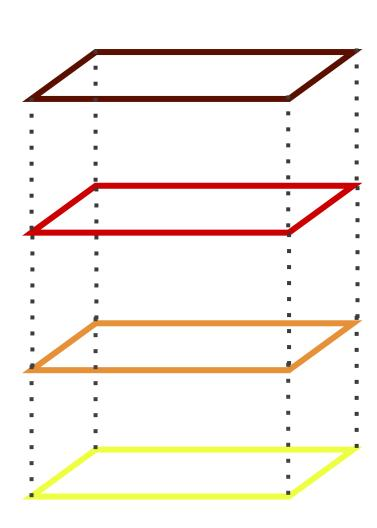
An **Experimental Lab** for technological experimentations, trials and tests in Architecture and Urbanism, WebDesign, Computer Science, Information Science and Copyright Laws and Licenses.



Hybrid Web **Collaborative Environment** bringing together Institutional users and Private users

Experimental Lab for technological trials and experimentations, tests in Architecture and Urbanism, WebDesign, Computer Science, Information Science and

A **Scientific Research Group** that gathers professors-researchers, undergraduate and graduate students from various areas of knowledge in critical and reflexive studies.



+ GRAFIA (BOTANYGRAFIA or ARTGRAFIA) and Open-Air Museum pilot project

Hybrid Web Collaborative Environment bringing together Institutional users and Private users

An **Experimental Lab** for technological experimentations, trials and tests in Architecture and Urbanism, WebDesign, Computer Science, Information Science and Copyright Laws and Licenses.

A **scientific Research Group** that gathers professors-researchers, undergraduate and graduate students from various areas of knowledge in critical and reflexive studies.

The Main Collection







84,645 Slides

49,500 Acetate negatives

16,766 Photographs



4,150 Glass Negatives



400,000 Architectural drawings



Knowledge Organization and

Information

Retrieval

Open Access

Architectural

Visual Culture

Preservation

Digitalization

Sharing

Expansion

Architecture

Knowledge Organization

Systems

- Debate on architecture, cultural heritage and documentation

Collective knowledge ==> Individual knowledge

ARQUIGRAFIA

- Representation of images, controlled vocabularies and user participation
- Knowledge organization in the Brazilian architecture domain (digital repository, the website databases)
- Indexing languages x Tags

- Its own software development (PHP)
- User-Centered Design (UCD)

Computer Science and Web design

Image Metadata Level	Type of Information
Descriptive metadata	Title, Number of the classification, Name, Country, State, City, District, Street, Image author, Tags, Image date, Project author, Construction date, Notes, Date of registration number, Date of cataloging
Structural metadata	Dimensions, width, height, resolution, color depth, color model
Administrative metadata	License (<i>Creative Commons</i>), Harvesting, Donors, Authorization form for web

distribution

Terminology work

Controlled Vocabulary + Tags by Users (Library and Team) Terminological standardization work

Alignment with the Art and Architecture thesaurus (Getty)

Tools

Free Software



Groupware Workbench



The Apache ODF Toolkit



Hibernate. Relational Persistence for Java



Mysql Database



Creative Commons





What connects architectures from different times and places?


Architecture can be understood as the relationship between opposite aspects such as: how open and how close, symmetry and asymmetry, vertical and horizontal, etc.

Open

Complex

What characteristics predominate in this architecture?

Save your impression





Museu Niemeyer



Q



VOLTAR









rampa, concreto

Comentários



Index LDs

Deixe seu comentário

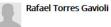
COMENTAR

Cada usuário é responsável por seus próprios comentários. O Arquigrafía não se responsabiliza pelos comentários postados, mas apenas por tornar indisponível no site o conteúdo considerado infringente ou danoso por determinação judicial (art.19 da Let 12.965/14).





SAIR



* Informações

Autor(es) da Imagem: Rafael Torres Gavioli

Data da Imagem:

08 de janeiro de 2015

Endereço:

Mal, Hermes, 999, Centro Cívico - Curitiba

Você conhece mais informações sobre esta arquitetura?

Por exemplo: Cidade, Autor do Projeto, Nome, Descrição, Bairro, Rua, Estado, País, Autor?



Ajude a completar dados!

Licença:



Localização:



Média de Interpretações do Museu Niemeyer

Registre você também impressões sobre o Museu Niemeyer











SAIR

Museu Niemeyer









Q,






Eu conheço pessoalmente esta arquitetura.

Estou no local.

Para cada um dos pares abaixo, quais são as qualidades predominantes na arquitetura que são visíveis nesta imagem?



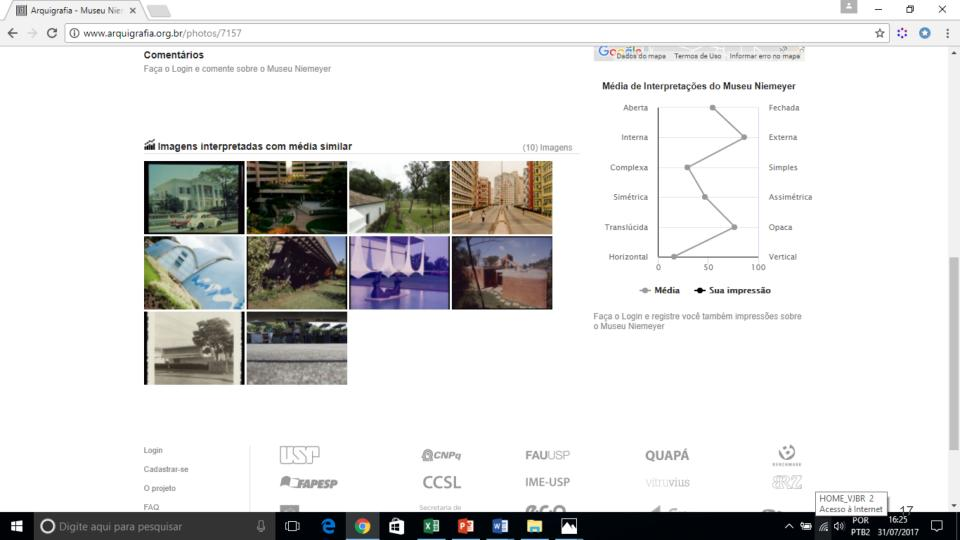
Simétrica (50 %) Assimétrica (50

Translúcida (50 Opaca (50 %)

Horizontal (50 Vertical (50 %)




rampa, concreto



Results

- The increasing in the number of users (students and architects)
- 42,000 images scanned (Library collection)
 - 7,231 images uploaded (Library collection / Creative Commons license)
- 2,600 images uploaded and cataloged by private users
- 1,782 images (Republican Museum of Itu /QUAPA)
- Landing page
- Open Air Museum pilot project



THE PILOT PROJECT

OPEN-AIR MUSEUM



_Comments in the form of audios on the photos present at Arquigrafia's Collection;

_Georeferenced photos;

_Possibility to enrich the discussion around the photographs while being at the places represented.

Photo: Priscilla Mitie Wazima

Next Steps

- Gamification
- Quizzes for architectural learning
- Improving the metadata and the indexing
- Evaluation model for images
- Expanding the iconographic base and the Open Air Museum
- Management of research data
- Using the International Image Interoperability Framework IIIF

INTEROPERABILITY WITH THE FUTURE

AND

COMMUNICATION THROUGH TIME

Thanks!